

NZ NOTICES TO MARINERS EDITION 19

15 September 2017

NZ 167/17 NEW ZEALAND – North Island – East Coast – Hauraki Gulf / Tīkapa Moana – Anchorite Rock. Virtual Aid to Navigation

1. Chart NZ 52 [147/17]

Insert the accompanying block showing amendment to aid to navigation,

centered on:

36° 25'.37S., 175° 06'.95E.

2. Chart NZ 53 [122/17]

Insert the accompanying block showing amendment to aid to navigation,

centered on:

36° 25'.66S., 175° 07'.01E.

3. Chart NZ 522 [122/17]

Insert the accompanying block showing amendment to aid to navigation,

centered on:

36° 25'.91S., 175° 08'.45E.

4. Chart NZ 532 [122/17]

Insert the accompanying block showing amendment to aid to navigation,

centered on:

36° 25'.91S., 175° 08'.45E.

Maritime New Zealand HITS 532/427

Note: No tracings are included for this notice.

To accompany New Zealand Notice to Mariners No. 167/17

NZ 52

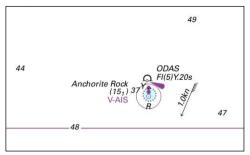


Image Size (mm) 62.8 x 38.1

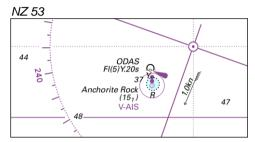


Image Size (mm) 62.4 x 31.2

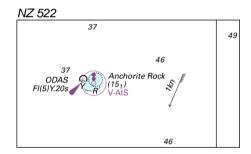


Image Size (mm) 58.7 x 33.6

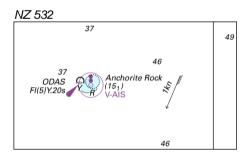


Image Size (mm) 58.7 x 33.6