

NZ NOTICES TO MARINERS **EDITION 15**21 July 2017

NZ 136/17 NEW ZEALAND – North Island – East Coast – Marsden Point. Depths, Dredged Area and Anchorages.

1. Former notices - NZ 98(T)/17 and NZ 111(P)/17 are cancelled.

2. Chart NZ 5219 [192/16]

Insert the accompanying block showing amendments to anchorage

areas, centered on:

35° 52'.90S., 174° 35'.22E.

the accompanying block showing amendments to anchorage

areas, centered on:

35° 56'.90S., 174° 33'.61E.

3. Chart NZ 5214 [192/16]

Insert the accompanying block showing amendments to dredged areas

and depths, centered on:

35° 49'.86S., 174° 29'.75E.

the accompanying block showing amendments to anchorages,

centered on:

35° 52'.88S., 174° 35'.27E.

Delete Chart note 'DREDGED AREAS' Below chart title

4. Chart NZ 5215 [89/17]

Insert the accompanying block showing amendments to dredged areas

and depths, centered on:

35° 49'.81S., 174° 29'.66E.

Delete Chart note 'DREDGED AREAS' Below chart title

NZ Light List: 3719

Northport Ltd. HITS 5214/147

Note: No tracings are included for this notice.

NZ 5214

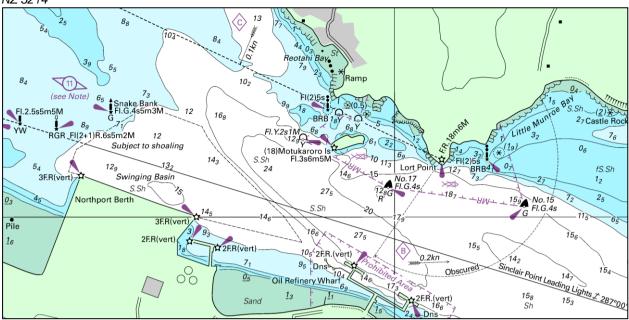


Image Size (mm) 165 x 82

NZ5214

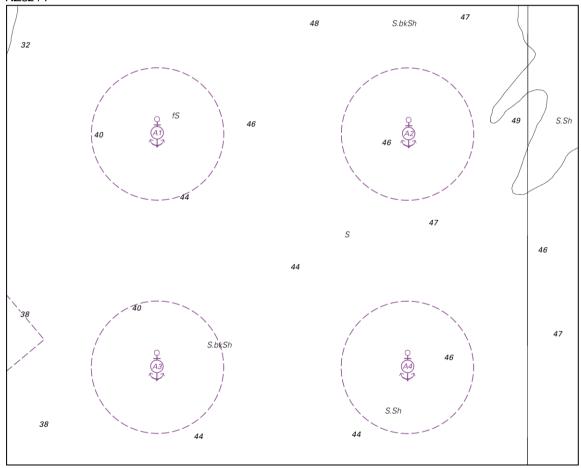


Image Size (mm) 151 x 122

NZ 5215

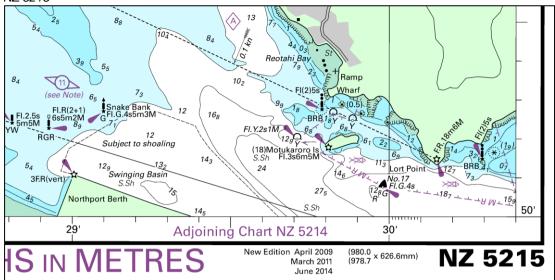


Image Size (mm) 146 x 74

NZ 5219

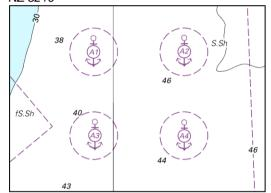


Image Size (mm) 68 x 49

To accompany New Zealand Notice to Mariners No. 136/17

NZ 5219

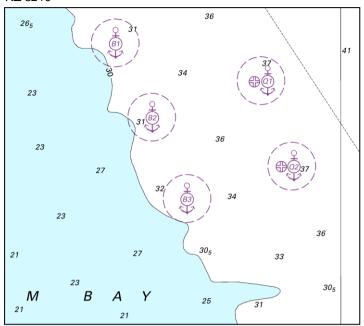


Image Size (mm) 94 x 84