

NEW ZEALAND - North Island - East Coast - Hen and Chicken Islands - Marotere Islands NZ 29/16 - Light.

Former notice - NZ 232(P)/15 is cancelled.

Chart NZ 52 [128/15]

Insert ★ FI(2)10s42m6M (a) 35° 52'.96S., 174° 41'.70E.

obscured sector at light: 272°-011° (99°) (a) above

Chart NZ 53 [254/15]

★ FI(2)10s42m6M Insert (a) 35° 52'.96S., 174° 41'.70E.

> obscured sector at light: 272°-011° (99°) (a) above

Chart NZ 521 [28/16]

Insert ★ FI(2)10s42m6M (a) 35° 52'.96S., 174° 41'.70E.

> obscured sector at light: 272°-011° (99°) (a) above

Chart NZ 522 [241/15]

Insert ★ FI(2)10s42m6M (a) 35° 52'.96S., 174° 41'.70E. (a) above

obscured sector at light: 272°-011° (99°)

Chart NZ 5219 [32/14]

★ FI(2)10s42m6M Insert (a) 35° 52'.96S., 174° 41'.70E.

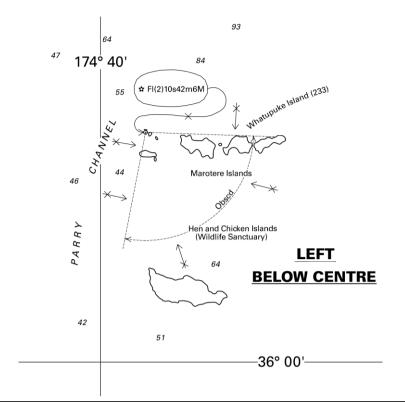
(a) above obscured sector at light: 272°-011° (99°)

Northport Ltd.

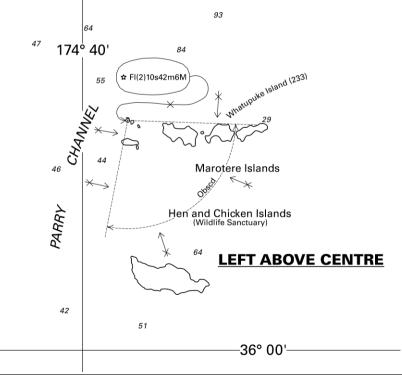
NZ Light List: 3713.5

NI 293/2015



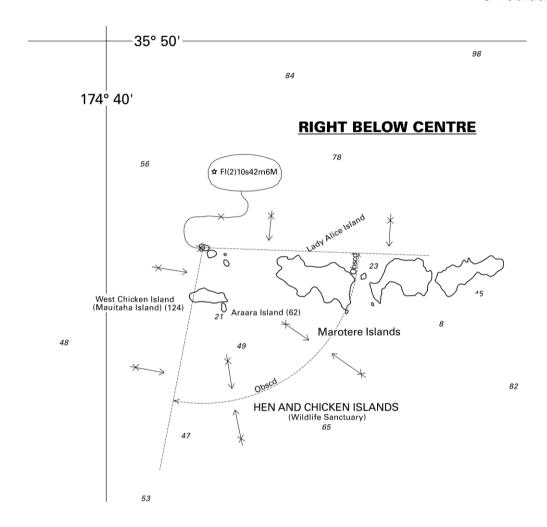


Issued as a guide to chart c	orrection. Use in conjunction with the approp	Use in conjunction with the appropriate NZ Notice to Mariners.	
LAST CORRECTION	NZ NTM No.	CHART No.	
NZ 128/15	NZ 29/16	NZ 52	

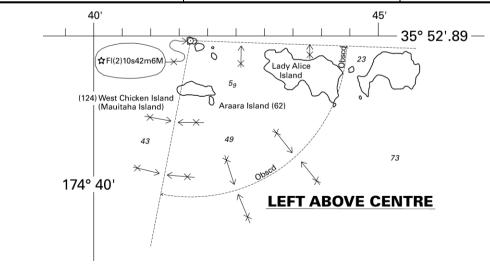


Issued as a guide to chart o	correction. Use in conjunction with the app	ropriate NZ Notice to Mariners.
LAST CORRECTION	NZ NTM No.	CHART No.
NZ 254/15	NZ 29/16	NZ 53



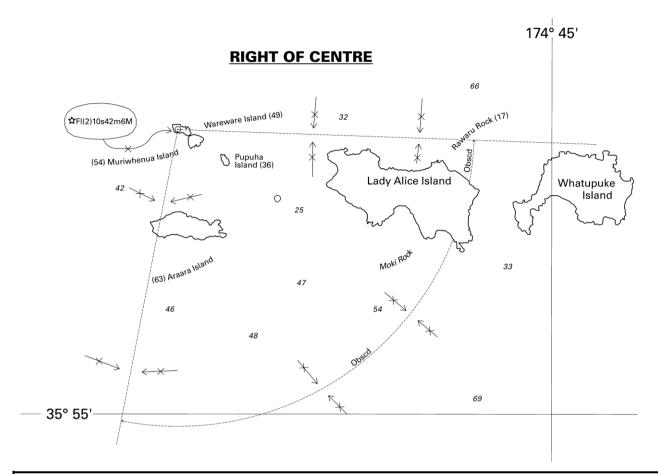


Issued as a guide to chart co	orrection. Use in conjunction with the approp	oriate NZ Notice to Mariners.
LAST CORRECTION	NZ NTM No.	CHART No.
NZ 28/16	NZ 29/16	NZ 521



Issued as a guide to chart c	orrection. Use in conjunction with the approp	oriate NZ Notice to Mariners.
LAST CORRECTION	NZ NTM No.	CHART No.
NZ 241/15	NZ 29/16	NZ 522





Issued as a guide to chart c	orrection. Use in conjunction with the approp	oriate NZ Notice to Mariners.
LAST CORRECTION	NZ NTM No.	CHART No.
NZ 32/14	NZ 29/16	NZ 5219