

NZ NOTICES TO MARINERS EDITION 25

12 December 2014

NZ 260/14 SOUTH PACIFIC OCEAN - Niue - Alofi Bay - Light.

Former notice - NZ 180(T)/13 is cancelled.

Chart NZ 845 [NC Apr 09]

Delete ★ Fl.10s8M 19° 02'.78S., 169° 55'.09W.

Chart NZ 845 (plan, Alofi Anchorage) [NC Apr 09]

Delete ★ Fl.10s19m8M 19° 02'.811S., 169° 55'.099W.

W.Or

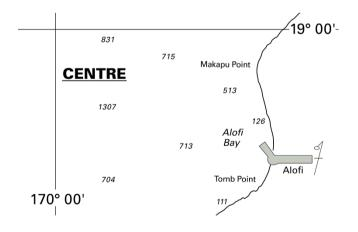
Chart NZ 14630 (INT 630) [120/02]

Delete ★ Fl.8M 19° 02'.8S., 169° 55'.1W.

Chart NZ 14631 (INT 631) [37/13]

Delete ★ Fl.8M 19° 02'.7\$., 169° 55'.2W.

Maritime New Zealand BA Light List (Volume K): 4657 NI 294/2014

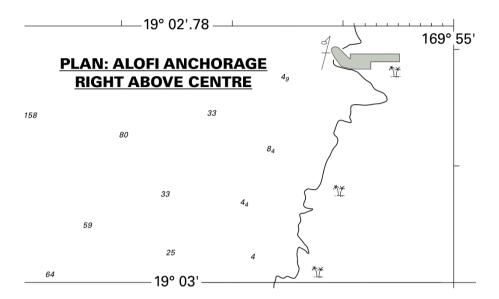


Issued as a guide to chart correction.		Use in conjunction with the appropriate NZ Notice to Mariners.	
LAST CORRECTION	NZ N	ITM No.	CHART No.
NC April 09	NZ :	260/14	NZ 845

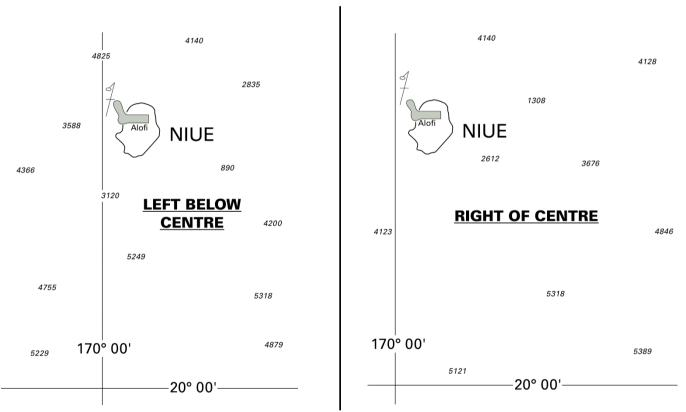


NZ NOTICES TO MARINERS EDITION 25 12 December 2014

Continued



Issued as a guide to chart c	orrection. Use in conjunction with the appro	priate NZ Notice to Mariners.
LAST CORRECTION	NZ NTM No.	CHART No.
NC April 09	NZ 260/14	NZ 845



Issued as a guide to chart correction.		Issued as a guide to chart correction.			
Use in conjunction with the appropriate NZ Notice to Mariners.		Use in conjunction with the appropriate NZ Notice to Mariners.			
LAST CORRECTION	NZ NTM No.	CHART No.	LAST CORRECTION	NZ NTM No.	CHART No.
NZ 120/02	NZ 260/14	NZ 14630	NZ 37/13	NZ 260/14	NZ 14631
		(INT 630)			(INT 631)