

NZ 135/14 SOUTH PACIFIC OCEAN – New Zealand – Chatham Islands – Rocks, Depths, Area to be Avoided, Magnetic Variation, Tidal Levels.

Chart NZ 26	83 [NC	Dec 13]
-------------	---------	----------

Insert	\oplus	44°03'.45S., 176°39'.78W.
	\oplus	44°03'.68S., 176°39'.78W.
Insert	limit of Area to be Avoided, TTTT, joining:	43° 47'.29S., 176° 56'.76W. (chart border) 43° 50'.86S., 176° 59'.30W. (chart border)
Insert	limit of <i>Area to be Avoided</i> , TTTT, joining:	43°54'.58S., 176°59'.30W. (chart border) 43°55'.81S., 176°57'.83W. 43°55'.86S., 176°51'.91W. 44°01'.65S., 176°45'.01W. 44°02'.32S., 176°44'.88W. 44°04'.30S., 176°43'.89W. (chart border)
Insert	legend, Area to be Avoided (see Note), centred on: legend, Area to be Avoided (see Note), centred on: legend, Area to be Avoided (see Note), centred on:	43° 48'.97S., 176° 57'.82W. 43° 55'.76S., 176° 55'.09W. 44° 03'.20S., 176° 44'.36W.

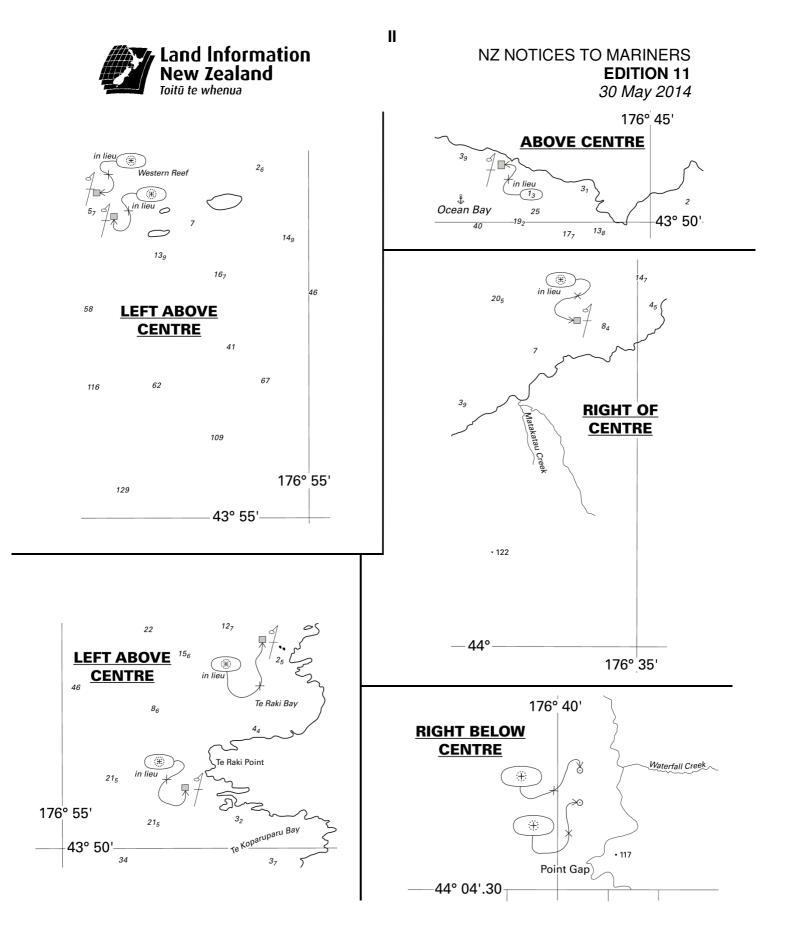
Note: No tracings are included for the Area to be Avoided limit and legends.

Replace	# with ∰ # with ∰ # with ∰	43° 48'.51S., 176° 53'.03W. 43° 49'.57S., 176° 53'.79W. 43° 52'.68S., 176° 57'.09W.
	# with ⊕ # with ⊕	43° 52'.85S., 176° 56'.92W. 43° 57'.68S., 176° 35'.60W.
Replace	depth 1_9 with depth 1_3	43°49'.59S., 176°46'.47W.
Replace	the existing note, AREA TO BE AVOIDED, with the accompanying note	below Tidal Levels Table
Delete	legend, Area to be Avoided (see Note), centered on:	43°56'.33S., 176°58'.26W. 44°01'.84S., 176°47'.80W.
Chart NZ 26	83 (plan, Ocean Bay) [NC Dec 13]	
Replace	depth 1_9 with depth 1_3 depth 3_9 with depth 3_3 depth 4_9 with depth 4_3	43° 49'.59S., 176° 46'.47W. 43° 49'.75S., 176° 46'.14W. 43° 50'.22S., 176° 47'.18W.
Chart NZ 26	83 (plan, Port Hutt) [NC Dec 13]	
Amend	magnetic variation to 24 °50'E (2013)	title block
Chart NZ 26	85 (plan, Waitangi Bay) [NC Dec 13]	
Replace	the existing note, AREA TO BE AVOIDED, with the accompanying note, centred on:	43°57'.190S., 176°34.113W.



NZ 135/14 SOUTH PACIFIC OCEAN – New Zealand – Chatham Islands – Rocks, Depths, Area to be Avoided, Magnetic Variation, Tidal Levels. (continued)

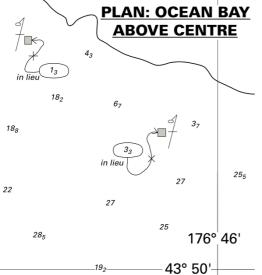
Chart NZ 2	685 (plan, Port Waitangi Wharf) [NC Dec 13]	
Insert	legend, Area to be Avoided (see Note), centred on:	43°56'.670S., 176°33'.350W.
Chart NZ 2	687 [NC Dec 13]	
Insert	limit of <i>Area to be Avoided</i> , TTTT, joining:	43°58'.65S., 176°13'.28W. (chart border) 44°03'.17S., 176°14'.00W. 44°03'.78S., 176°13'.54W. 44°07'.56S., 176°05'.90W. (chart border)
	limit of Area to be Avoided, TTTT, joining:	44°14'.55S., 176°30'.00W. (chart border) 44°15'.90S., 176°26'.98W. (chart border)
Insert	legend, Area to be Avoided (see Note), centred on: legend, Area to be Avoided (see Note), centred on: legend, Area to be Avoided (see Note), centred on:	44° 01'.64S., 176° 13'.85W. 44° 05'.92S., 176° 09'.35W. 44° 15'.26S., 176° 28'.32W.
Note: No tra	acings are included for the Area to be Avoided limit and legends.	
Replace	the existing Tidal Levels Table with the accompanying block	below chart title
Replace	the existing note, AREA TO BE AVOIDED, with the accompanying note	below chart title
Chart NZ 2	687 (plan, Flower Pot) [NC Dec 13]	
Insert	legend, Area to be Avoided (see Note), centred on:	43°13'.257S., 176°14'.805W.
Amend	magnetic variation to 25°15'E (2014). Annual increase 3'.	title block
Chart NZ 2	687 (plan, Owenga) [NC Dec 13]	
Insert	legend, Area to be Avoided (see Note), centred on:	44°00'.380S., 176°21'.300W.
Amend	magnetic variation to 25 °05'E (2014).	title block
New Zealar NI 127/2014	nd Hydrographic Authority 1	

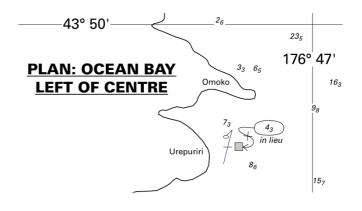


Issued as a guide to chart c	correction. Use in conjunction with the approp	priate NZ Notice to Mariners.
LAST CORRECTION	NZ NTM No.	CHART No.
NC Dec 13	NZ 135/14	NZ 2683

II

Land Information New Zealand Toitū te whenua

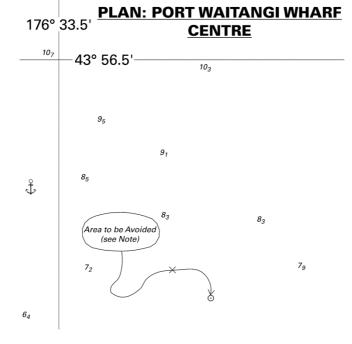




NZ NOTICES TO MARINERS

EDITION 11 30 May 2014

Issued as a guide to chart c	orrection. Use in conjunction with the appr	opriate NZ Notice to Mariners.
LAST CORRECTION	NZ NTM No.	CHART No.
NC Dec 13	NZ 135/14	NZ 2683



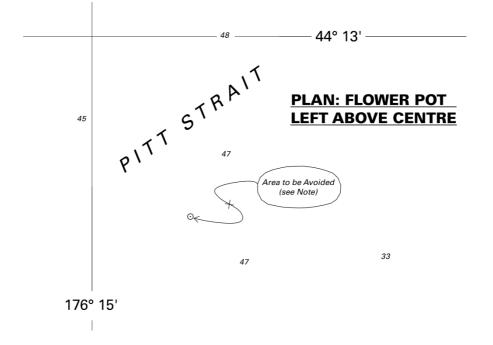
Issued as a guide to chart of	orrection. Use in conjunction with the approp	priate NZ Notice to Mariners.
LAST CORRECTION	NZ NTM No.	CHART No.
NC Dec 13	NZ 135/14	NZ 2685

11

II

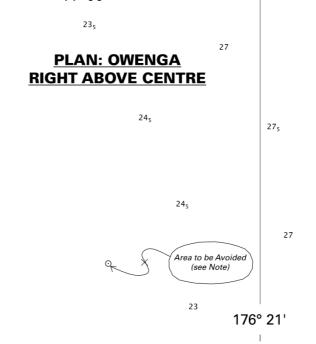


NZ NOTICES TO MARINERS EDITION 11 30 May 2014



Issued as a guide to chart c	orrection. Use in conjunction with the approp	priate NZ Notice to Mariners.	
LAST CORRECTION	NZ NTM No.	CHART No.	
NC Dec 13	NZ 135/14	NZ 2687	

_____ 44° 00'_____



Issued as a guide to chart c	orrection. Use in conjunction with the appro	priate NZ Notice to Mariners.
LAST CORRECTION	NZ NTM No.	CHART No.
NC Dec 13	NZ 135/14	NZ 2687

To accompany New Zealand Notice to Mariners No. 135/14

Chart No. NZ 2683

AREA TO BE AVOIDED To avoid risk of pollution all vessels greater than 500 gross register tonnage or 40 metres length overall shall avoid the area. Exemptions apply to: a. All vessels of the Royal New Zealand Navy. b. Vessels having obtained permission from the Chatham Islands Harbourmaster to visit a port in the Chatham Islands. See New Zealand Annual Notices to Mariners 10 for details.

Chart No. NZ 2685

AREA TO BE AVOIDED To avoid risk of pollution all vessels greater than 500 gross register tonnage or 40 metres length overall shall avoid the area of this chart. Exemptions apply to: a. All vessels of the Royal New Zealand Navy. b. Vessels having obtained permission from the Chatham Islands Harbourmaster to visit a port in the Chatham Islands. See New Zealand Annual Notices to Mariners 10 for details.

Chart No. NZ 2687

AREA TO BE AVOIDED To avoid risk of pollution all vessels greater than 500 gross register tonnage or 40 metres length overall shall avoid the area. Exemptions apply to: a. All vessels of the Royal New Zealand Navy. b. Vessels having obtained permission from the Chatham Islands Harbourmaster to visit a port in the Chatham Islands. See New Zealand Annual Notices to Mariners 10 for details.

Tidal Levels referred to Datum of Soundings							
Place	Lat S	Long W	Heig MHWS	hts in met MHWN	res above D MLWN	atum MLWS	Datum and Remarks
Flower Pot	44°14′	176°14′	1.0	0.8	0.2	0.0	4.880 metres below LINZ mark code EHN8.
Owenga	44°02′	176°22′	1.4	1.1	0.3	0.0	3.590 metres below LINZ mark code EBRK.