

NZ NOTICES TO MARINERS EDITION 19 15 September 2006

NZ 181/06 SOUTH PACIFIC OCEAN – Western Portion – Dangers.

Chart NZ 14052 (INT 52) [174/06]

Insert 14° 36'.00S., 168° 58'.00W.

Chart NZ 14061 (INT 61) [248/05]

Insert (14° 36'.00S., 168° 58'.00W.

, breaking 1000m and 2000m contours24° 22'.00S., 128° 34'.00W.

Chart NZ 14605 (INT 605) [235/05]

Insert 14° 36'.00S., 168° 58'.00W.

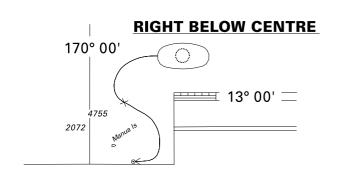
Chart NZ 14606 (INT 606) [200/05]


Insert 14° 36'.00S., 168° 58'.00W.

Chart NZ 14607 (INT 607) [131/06]

Insert (a), breaking 2000m contour 24° 22'.00S., 128° 34'.00W.

SHOM Notice 7166 NI 182/2006



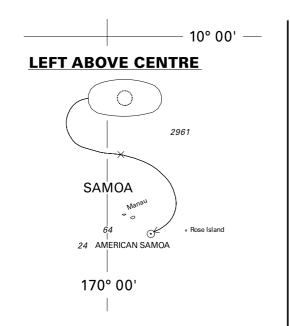


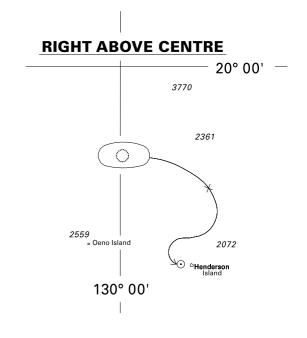
Issued as a guide to chart correction.			Issued as a guide to chart correction.		
Use in conjunction with the appropriate NZ Notice to Mariners.			Use in conjunction with the appropriate NZ Notice to Mariners.		IZ Notice to Mariners.
LAST CORRECTION	NZ NTM No.	CHART No.	LAST CORRECTION	NZ NTM No.	CHART No.
NZ 174/06	NZ 181/06	NZ 14052 (INT 52)	NZ 131/06	NZ 181/06	NZ 14607 (INT 607)



NZ NOTICES TO MARINERS EDITION 19


15 September 2006





Issued as a guide to chart correction.							
Use in conjunction with the appropriate NZ Notice to Mariners.							
LAST CORRECTION	NZ NTM No.	CHART No.					
NZ 248/05	NZ 181/06	NZ 14061 (INT 61)					

RIGHT ABOVE CENTRE 170° 00' 5647 1097 Manau Is Ta'u 2427 AMERICAN SAMOA 15° 00'



Issued as a guide to chart correction.			Issued as a guide to chart correction.		
Use in conjunction with the appropriate NZ Notice to Mariners.			Use in conjunction with the appropriate NZ Notice to Mariners.		IZ Notice to Mariners.
LAST CORRECTION	NZ NTM No.	CHART No.	LAST CORRECTION	NZ NTM No.	CHART No.
NZ 235/05	NZ 181/06	NZ 14605 (INT 605)	NZ 200/05	NZ 181/06	NZ 14606 (INT 606)